THE GREAT POTTER YACHTER

NORTHWEST ESCAPE

AND

MESSABOUT

September 2003

"There is nothing – absolutely nothing – half so much fun doing as simply messing about in boats."

> Kenneth Grahame "The Wind in the Willows"

MISSION STATEMENT

The mission

Test the feasibility of extended trailer/sails to the Pacific Northwest to advance the cause of Potterdom.

To that end

A small group of dedicated Potters will therefore rendezvous and trailer their sailing vessels to the Puget Sound area to explore the wilds thereof.

As always

Our ultimate goal will be as the Commodore of the Potter Yachters, Rich McDevitt, has commanded,

HAVE FUN!

THE GAME PLAN

Day 1: Wednesday, Sept. 10. Rendezvous at Orland, CA at 0800. (Approximately 100 miles north of Sacramento on I-5.) Depart for Cottage Grove, OR at 0900. Stay overnight around Cottage Grove. Distance: 355 miles. Driving Time: 6 hours.

Day 2: Thursday, Sept. 11. Drive to Fair Harbor, WA. Distance: 276 miles. Driving Time: 5 hours. Launch at Fair Harbor, position car at Gig Harbor, stay overnight at Fair Harbor.

Day 3: Friday, Sept.12. Depart Fair Harbor for Jarrell's Cove. Distance: 6 nm. Sailing time: 2 hours. Stay overnight.

Day 4: Saturday, Sept. 13. Depart Jarrell's Cove for Boston Harbor. Distance: 12 or 14 nm, depending on way we go. Sailing Time: 4 to 5 hours. Stay for two nights at Boston Harbor.

Day 5: Sunday, Sept. 14. Open day at Boston Harbor.

Day 6: Monday, Sept. 15. Depart Boston Harbor for Longbranch Marina. Distance: 10.6 nm. Sailing Time: 3+35 hours. Stay overnight at Longbranch Marina.

Day 7: Tuesday. Sept. 16. Depart Longbranch Marina for Gig Harbor. Distance 15.2 nm. Sailing Time: 5 hours. Pull out and stay the night at Gig Harbor as many good facilities in the area.

Day 8: Wednesday, Sept. 17. Depart Gig Harbor for points south. Stay overnight somewhere along the way.

Day 9: Thursday, Sept. 18. Depart wherever we stay for home.

RENDEZVOUS REMAIN OVERNIGHT DISTANCES AND TIMES

RENDEZVOUS

Time: 8:00 A.M. Wednesday morning, September 10, 2003

Location: Orland, CA , Berry Patch Café I-5 at second off ramp (going north)

Depart: 9:00 A.M. for Cottage Grove, OR

REMAIN OVERNIGHT

Cottage Grove, OR

DISTANCE AND TIMES

Orland, CA to Cottage Grove, OR:	355 miles/ 6 hours
Cottage Grove, OR to Fair Harbor, WA:	276 miles/ 5 hours
Fair Harbor, WA to Gig Harbor, WA:	27 miles/ 55 minutes
Gig Harbor, WA to Cottage Grove, OR:	278 miles/ 5 hours

DRIVING DIRECTIONS

ORLAND, CA TO FAIR HARBOR WA

Directions

- 1. Take I-5 NORTH go 465.9 mi
- 2. Take the I-205 NORTH exit go 36.6 mi
- 3. Take the I-5 NORTH exit go 96.7 mi
- 4. Take the US-101 NORTH exit go 17.3 mi
- 5. Continue on RAMP go 0.2 mi
- 6. Turn **R**on **WA-3** go **2.6** mi
- 7. Continue on N 1ST ST go 0.2 mi
- 8. Turn Con E PINE ST go 0.1 mi
- 9. Continue on **WA-3** go **11.8** mi
- 10. Turn Con E GRAPEVIEW LOOP RD go 2.5 mi
- 11. E GRAPEVIEW LOOP RD becomes GRAPEVIEW LOOP RD go 0.2 mi
- 12. Continue on E GRAPEVIEW LOOP RD go 1.7 mi
- 13. Turn Oon GRAPEVIEW LOOP RD go 1.0 mi
- 14. Turn Ron TREASURE ISLAND RD go 0.1 mi
- 15. Turn **O**on **GRAPEVIEW POINT RD** go **0.1** mi
- 16. Arrive at the center of FAIR HARBOR, WA

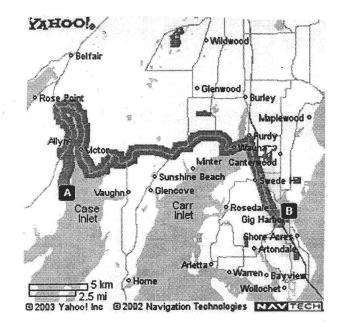
Note: I-205 North bypasses the confusion when I-5 goes through Portland, OR. It takes a few more miles, but unless you've been through Portland on I-5, I strongly recommend you take I-205 North until it rejoins I-5 North.

DRIVING DIRECTIONS

FAIR HARBOR TO GIG HARBOR

Directions

- 1. Starting in FAIR HARBOR, WA on GRAPEVIEW POINT RD go 0.1 mi
- 2. Turn Ron TREASURE ISLAND RD go 0.1 mi
- 3. Turn Ron GRAPEVIEW LOOP RD go 2.7 mi
- 4. Make a Hard Turn on E WA-3 go 2.9 mi
- 5. Turn **B**on **E WA-302** go **5.0** mi
- 6. E WA-302 becomes ROCKY BAY POINT RD KP N go 1.1 mi
- 7. Continue on WA-302 KP N go 5.5 mi
- 8. Continue on WA-302 go 5.0 mi
- 9. Take WA-16 EAST go 1.4 mi
- 10. Continue on WA-16 EAST/WA-16 NW go 1.5 mi
- 11. WA-16 EAST/WA-16 NW becomes WA-16 EAST go 0.9 mi
- 12. Take the PIONEER WAY exit go 0.3 mi
- 13. Turn **O**on **PIONEER WAY** go **0.8** mi
- 14. Turn Ron HARBORVIEW DR go 0.1 mi
- 15. Arrive at the center of GIG HARBOR, WA

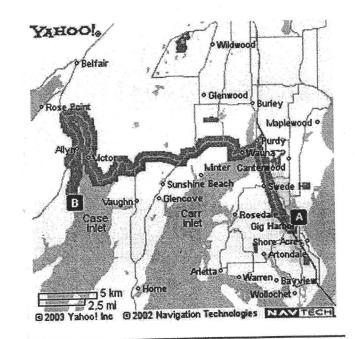


DRIVING DIRECTIONS

GIG HARBOR TO FAIR HARBOR

<u>Dir</u>ections

- 1. Starting in GIG HARBOR, WA on HARBORVIEW DR go 0.1 mi
- 2. Turn **D**on **PIONEER WAY** go **0.6** mi
- 3. Turn Uto take WA-16 WEST go 0.2 mi
- 4. Turn B to take WA-16 WEST go 1.1 mi
- 5. Continue on WA-16 WEST/WA-16 NW go 1.5 mi
- 6. Continue on WA-16 WEST go 0.9 mi
- 7. Take the PURDY DR NW exit go 0.5 mi
- 8. Continue on PURDY DR NW go 0.8 mi
- 9. Turn **O**on **WA-302** go **4.3** mi
- 10. Continue on WA-302 KP N go 6.5 mi
- 11. WA-302 KP N becomes E WA-302 go 5.0 mi
- 12. Turn **D**on **E WA-3** go **2.9** mi
- 13. Make a Sharp UTurn on GRAPEVIEW LOOP RD go 2.7 mi
- 14. Turn Con TREASURE ISLAND RD go 0.1 mi
- 15. Turn Con GRAPEVIEW POINT RD. go 0.1 mi
- 16. Arrive at the center of FAIR HARBOR, WA




DRIVING DIRECTIONS

GIG HARBOR, WA TO ORLAND, CA

Directions

- 1. Starting in GIG HARBOR, WA on HARBORVIEW DR go < 0.1 mi
- 2. Bear Ron SOUNDVIEW DR go 1.3 mi
- 3. Continue on OLYMPIC DR go 0.2 mi
- 4. Turn Bon OLYMPIC DR NW go 0.3 mi
- 5. Turn Oto take WA-16 EAST go 8.5 mi
- 6. Take the I-5 SOUTH exit go 124.2 mi
- 7. Take the I-205 SOUTH exit go 36.6 mi
- 8. Take the I-5 SOUTH exit go 466.2 mi
- 9. Arrive at ORLAND, CA




Washington, Seattle, Steilacoom, Cormorant Passage

Tides

September 2003

N 47° 10.4' / W 122° 36.2'



** Sun and Moon Rise and Set Times HAVE NOT Been Adjusted for Daylight Savings.

GPS COORDINATES

MARINAS

Boston Harbor 47.08.5 N 122-54.1 W

Fair Harbor 47-20.5 N 122-49.8 W

Gig Harbor 47-19.8 N 122-34.7 W

Jarrell's Cove 47-17.0 N 122-53.2 W

Longbranch Marina 47-12.6 N 122-45.3 W

Steilacoom Marina 47-10.2 N 122-36.1 W

WAYPOINTS

Batch Passage – East End 47-11.2 N 122-40.3 W

Batch Passage – West End 47-11.7 N 122-42.3 W

Devil's Head 47-09.8N 122-45.5W

Drayton Passage 47-12.0 N 122-44.0 W Johnson Point 47-10.8 N 122-48.8 W

Peale Passage – North end 47-13.7 N 122-55.3 W

Point Evans 47-17.0 N 122.32.5 W

Toliva Shoal 47-12.5 N 122-36.6 W

THURSDAY September 11

Launch at Fair Harbor. See chart 2, #3

Notes:

Stay overnight at Fair Harbor Marina. Tel # (360) 426-4028. There are supplies and groceries at the Marina but be prepared to cook own meals.

We will have to shuttle at least one car to Gig Harbor, 27 miles away. You can leave your car in the public parking lot, next to the launch ramp at Fair Harbor or take it to Arabella's Landing Marina in Gig Harbor where we will pull out. Parking at Arabella's is \$5.00 per night.

FRIDAY

September 12

FAIR HARBOR TO JARRELL'S COVE

Depart Fair Harbor for Jarrell's Cove. (See chart 2, #3 to # 2.)

Jarrell's Cove GPS coordinates:

47-17.0 N 122-53.2 W

Navigation: See chart #2

Heading	Distance	<u>Time @3kts/hr</u>
090	1.0 nm	0+20
155	1.0 nm	0+20
220	3.0 nm	1+00
180	<u>1.0 nm</u>	<u>0+20</u>
	6.0 nm	2+00

Note: Stay overnight at Jarrell's Cove Marina. Tel # (360) 426-8823. Limited facilities so be prepared to cook own dinner and breakfast.

SATURDAY September 13

JARRELL'S COVE TO BOSTON HARBOR

Depart Jarrell's Cove for Boston Harbor. (See chart 2, #2 to #11.)

Boston Harbor GPS coordinates:

47-08.5 N 122-54.1 W

Navigation: See chart #2

Headings: To be determined. We will sail south, down the west or east side of Hartstene Island. (See chart #2)

Distance: Either 12 or 14 nm, depending on which way we go.

Time: 4 to 5 hours.

Note: When sailing south on the western side of Hartstene Island, sail down Peale Passage. The northern entrance to Peale Passage is one nautical mile south of the Graham Bridge and may be hard to find. GPS coordinates are:

Peale Passage – North end 47-13.7 N 122-55.3 W

Note: Stay for two nights at Boston Harbor Marina. Tel # (360) 357-5670. Local sailing in the area is reported to be very good. Sunday is an open day. Perhaps we can sail to Olympia Harbor for lunch. It is 6 nm to the south down Budd Inlet.

MONDAY September 15

BOSTON HARBOR TO LONGBRANCH MARINA

Depart Boston Harbor for Longbranch Marina (See chart 2, #11 to #7.)

Longbranch Marina GPS coordinates:

47-12.6 N 122-45.3 W

Navigation: See chart 2

Distance	Time @3kts/hr
3.6 nm	1+15
1.0 nm	+20
2.2 nm	+45
1.3 nm	0+25
1.5 nm	0+30
<u>1.0 nm</u>	<u>0+20</u>
10.6 nm	3+35
	3.6 nm 1.0 nm 2.2 nm 1.3 nm 1.5 nm <u>1.0 nm</u>

Note: Stay overnight at Longbranch Marina. Dockmaster is Mark Runions, Tel # (253) 884-5137. Facilities are minimal so be prepared to cook own dinner and breakfast. There are no reservations and it is first come, first served. We can call ahead and let them know we are coming.

TUESDAY September 16

LONGBRANCH MARINA TO GIG HARBOR

Depart Longbranch Marina for Gig Harbor (See chart 2, #7 to chart 1, #4.)

Gig Harbor GPS coordinates:

47-19.8 N 122-34.7 W

Navigation: See charts 1 and 2.

Heading	Distance	<u>Time @3kts/hr</u>
090	3.7 nm	1+15
040	3.5 nm	1+10
005	4.5 nm	1+30
310	<u>3.5 nm</u>	1+10
	15.2 nm	5+05

Notes:

We must depart Longbranch Marina no later than 10 A.M. to catch the low tide to shoot the Tacoma Narrows.

Stay overnight at Arabella's Landing Marina. (Center of town, next to Bayview Dock, the longest dock in town.) Tel # (253) 851-1793. Nice restaurants, a motel, and B & B nearby.

